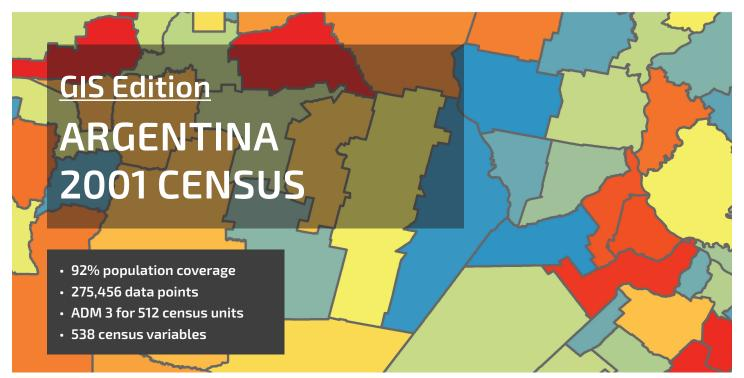
PRODUCT FACT SHEET | East View Global Census Archive®

Source | Production | Analysis



More than numbers. Census data provide unparalleled insight into the world's demographic, social, and economic development. The Argentina 2001 Census, part of the East View Global Census Archive® (GCA), addresses a wide range of topics at the highest level of detail possible.

Making information available. When initially acquired, the census data is stored in a complex database structure, with attribute descriptions in Spanish, limiting access to those with significant database management and programming experience. East View simplifies access, formatting the collection into an easy-to-use geodatabase which can be visualized using any GIS software and providing a comprehensive guide. Additionally, East View provides the original census documentation, allowing researchers to see first-hand how the data was gathered.

Note: The Argentina 1991 and 2010 censuses (GIS editions) are also available through GCA

CENSUS OVERVIEW

Year: 2001 Population Coverage %: 92 Geography Coverage %: 100 Smallest Geography Name: Departmentos ADM Level: 3 Polygons at ADM: 512 Number of Questions: 40 Number of Answers: 538 Data Points: 275,456 Urban/FG: FG

DELIVERABLES

The Argentina 2001 Census has 92% population coverage, over 275,000 data points, and consists of:

Geodatabase

- Intuitive organization of census data
- Administrative boundary vector data at ADM 3 (Departmentos) for 512 census units
- Vector and aggregated tabular data at the Departmentos level

Shapefiles

• All vector and census data in ESRI Shapefile format

Census Guide

Detailed descriptions for 538 census variables

Original Census Documentation and Database

- · Delivered in native format
- Census questionnaires

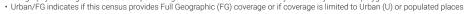
Metadata

• Full attribute level metadata in FGDC ISO format

Notes

• Population Coverage % indicates the percentage of total population of the country during the census year that this census covers

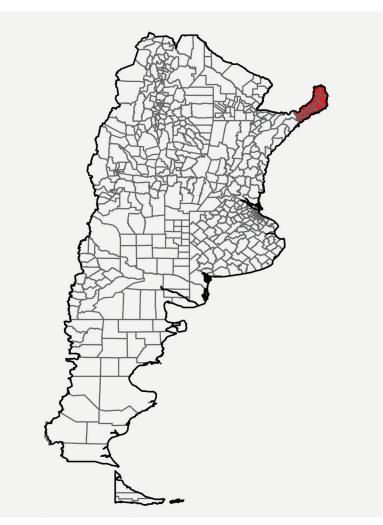
• Geography Coverage % indicates the percentage of the total area of the country covered by the ADM polygons in this census





EAST VIEW GLOBAL CENSUS ARCHIVE®

Argentina 2001 Census – GIS Edition



ADM 3/0 boundaries for all of Argentina; area in red, over Misiones Province, is available as sample data

CENSUS QUESTIONS

Below is a representative sample of census questions included in the Argentina 2001 Census.

1. Demographic

Relationship / Sex / Marital status / Fertility

2. Migration

Place of birth / Citizenship / Duration of residence / Place of previous / Usual residence

3. Social

Literacy / School attendance / Educational attainment / Field of education / Ethnicity and indigenous peoples

4. Economic

Activity status / Occupation / Industry / Status in employment

5. Housing

Occupancy status / Ownership / Rooms / Water supply system / Drinking water / Toilet / Sewage disposal / Bathing facilities / Kitchen / Fuel used for cooking / Lighting and/or electricity / Solid waste disposal / Piped gas / Construction material of outer walls / Construction material of floor, roof / State of repair / Characteristics of head or other reference member of household / Information and communications technology devices / Durable household appliances

For more information about the Argentina 2001 Census, including the availability of corresponding non-GIS materials (published results, supporting questionnaires, other census ephemera, etc.), please contact geospatial@eastview.com

